

India Meteorological Department (Ministry of Earth Sciences)

BULLETIN NO. 10 (BOB/09/2022)

TIME OF ISSUE: 1130 HOURS IST DATED: 08.12.2022

FROM: INDIA METEOROLOGICAL DEPARTMENT (FAX NO. 24643965/24699216/24623220)

TO: CONTROL ROOM, NDM, MINISTRY OF HOME AFFAIRS (FAX.NO. 23093750)

CONTROL ROOM NDMA (FAX.NO. 26701729)

CABINET SECRETARIAT (FAX.NO.23012284, 23018638)

PS TO HON'BLE MINISTER FOR S & T AND EARTH SCIENCES (FAX NO.23316745)

SECRETARY, MOES (FAX NO. 24629777)

H.Q. (INTEGRATED DEFENCE STAFF AND CDS) (FAX NO. 23005137/23005147)

DIRECTOR GENERAL, DOORDARSHAN (23385843)

DIRECTOR GENERAL, AIR (23421105, 23421219)

PIB MOES (FAX NO. 23389042)

UNI (FAX NO. 23355841)

D.G. NATIONAL DISASTER RESPONSE FORCE (NDRF) (FAX NO. 26105912, 2436 3260)

DIRECTOR, PUNCTUALITY, INDIAN RAILWAYS (FAX NO. 23388503)

CHIEF SECRETARY, ANDAMAN & NICOBAR ISLANDS (FAX NO. 03192-232656)

CHIEF SECRETARY, GOVT. WEST BENGAL (FAX NO. 033-22144328)

CHIEF SECRETARY, GOVT. OF ODISHA (FAX NO. 0674 -2536660)

CHIEF SECRETARY, GOVT. OF ANDHRA PRADESH (FAX NO. 0863-2441029, 08645-246600)

CHIEF SECRETARY, GOVT. OF TAMIL NADU (FAX NO. 044-25672304)

CHIEF SECRETARY, GOVT. OF PUDUCHERRY (FAX NO. 0413-2337575, 2334145)

Sub: Cyclonic Storm "Mandous" pronounced as "Man-Dous" over Southwest Bay of Bengal (Cyclone Alert for north Tamil Nadu, Puducherry and south Andhra Pradesh coasts): Yellow Message

The cyclonic storm "Mandous" pronounced as "Man-Dous" over Southwest Bay of Bengal moved nearly west-northwestwards with a speed of 11 kmph during past 6 hours, and lay centered at 0830 hours IST of today, the 08th December, 2022 over Southwest Bay of Bengal, near latitude 9.5°N and longitude 83.8°E, about 300 km east-northeast of Trincomalee (Sri Lanka), 420 km east-southeast of Jaffna (Sri Lanka), 460 km east-southeast of Karaikal and about 550 km southeast of Chennai.

It is very likely to move west-northwestwards and cross north Tamil Nadu, Puducherry and adjoining south Andhra Pradesh coasts between Puducherry and Sriharikota with a maximum sustained wind speed of 65-75 kmph gusting to 85 kmph around mid night of 09th December.

Forecast track and intensity are given below:

Date/Time(IST)	Position (Lat. ⁰ N/ long. ⁰ E)	Maximum sustained surface wind speed (Kmph)	Category of cyclonic disturbance
08.12.22/0830	9.5/83.8	75-85 gusting to 95	Cyclonic Storm
08.12.22/1130	9.8/83.5	80-90 gusting to 100	Cyclonic Storm
08.12.22/1730	10.3/82.9	80-90 gusting to 100	Cyclonic Storm
08.12.22/2330	10.8/82.3	80-90 gusting to 100	Cyclonic Storm
09.12.22/0530	11.3/81.7	75-85 gusting to 95	Cyclonic Storm
09.12.22/1730	12.1/80.6	70-80 gusting to 90	Cyclonic Storm
10.12.22/0530	12.6/79.9	55-65 gusting to 75	Deep Depression
10.12.22/1730	12.8/79.5	30-40 gusting to 50	Depression

Warnings:

(i) Rainfall (warning graphics enclosed)

- ❖ 08th December:- Light to moderate rainfall at most places with heavy to very heavy falls at isolated places very likely over coastal Tamil Nadu, Puducherry & Karaikal and isolated heavy rainfall over adjoining areas of south coastal Andhra Pradesh and Rayalaseema.
- ❖ 09th December:- Light to moderate rainfall at most places with heavy to very heavy rainfall at a few places and extremely heavy rainfall at isolated places very likely over north coastal Tamil Nadu, Puducherry and isolated heavy to very heavy rainfall likely over adjoining south Coastal Andhra Pradesh and north interior Tamilnadu and Rayalaseema.
- ❖ 10th December:- It is likely to reduce to Light to moderate rainfall at most places with heavy to very heavy rainfall at isolated places likely over north Tamil Nadu and Rayalaseema and south Andhra Pradesh.

(ii) Wind warning:

- ❖ Southwest Bay of Bengal:- Gale wind, speed reaching 75-85 kmph gusting to 95 kmph prevailing over southwest Bay of Bengal. It would further increase becoming 80-90 kmph gusting to 100 kmph, over the same region during 08th noon to 08th night. It would decrease thereafter gradually becoming 75-85 kmph gusting to 95 kmph, over the same region from 9th morning and 70-80 kmph gusting to 90 kmph from 9th December evening.
- ❖ Along & off Tamil Nadu, Puducherry, south Andhra Pradesh and north Sri Lanka coasts:- Squally wind, speed reaching 40-50 kmph gusting to 60 kmph, likely to commence along & off Tamil Nadu, Puducherry, south Andhra Pradesh and north Sri Lanka coasts from 08th December afternoon, becoming 50-60 kmph gusting to 70 kmph from 9th December morning and 65-75 kmph gusting to 85 kmph from 09th December evening to early hours of 10th December.. It is likely to reduce gradually thereafter becoming 55-65 kmph gusting to 75 kmph by morning of 10th December and then to 30-40 kmph gusting to 50 kmph by 10th December night.
- ❖ Gulf of Mannar: Squally wind, speed reaching 40-50 kmph gusting to 60 kmph, likely over Gulf of Mannar from 08th December evening becoming 50-60 kmph gusting to 70 kmph from 09th December evening to early hours of 10th December and 40-50 kmph gusting to 60 kmph by 10th December morning.
- Southeast Bay of Bengal:- Squally wind, speed reaching 40-45 kmph gusting to 55 kmph, is likely to prevail over Southeast Bay of Bengal on 8th Dec.

(iii) Sea condition

- Sea condition likely to be high over Southwest bay of Bengal and rough to very rough over adjoining areas of Westcentral and Southeast Bay of Bengal till early hours of 10th December and improve gradually thereafter.
- ❖ Sea condition likely to be rough to very rough along & off South Andhra Pradesh, Tamil Nadu, Puducherry and Sri Lanka coasts on 08th and 10th and high on 9th December.

(iv) Storm Surge Warning

The storm surge of about 0.5 m height above the astronomical tide likely to inundate low lying areas of north coastal Tamilnadu and Puducherry during the time of landfall.

(v) Fishermen Warning (warning graphics enclosed)

Fishermen are advised not to venture into:

- Southeast Bay of Bengal on 08th December.
- Southwest Bay of Bengal during 08th-10th December
- Along & off Sri Lanka coast during 08th-09th December.
- Along & off Tamilnadu, Puducherry and South Andhra Pradesh coasts and Gulf of Mannar during 08th-10th December.
- Fishermen out at sea should return to the coast or move to the safe area.

(vi) Adverse Weather Warning for onshore and off-shore operations

Regulate on-shore and off-shore operations over Southwest Bay of Bengal; along & off Tamil Nadu-Puducherry-South Andhra Pradesh coasts and Gulf of Mannar during 08th-10th December.

(vii) Damage expected over Coastal Tamilnadu, Puducherry and adjoining south coastal Andhra Pradesh

- Damage to thatched houses/ huts. Unattached metal sheets may fly.
- Minor damage to power and communication lines.
- Major damage to Kutcha and some damage to Pucca roads. Flooding of escape routes.
- Breaking of tree branches, uprooting of small trees. Dead limbs blown from trees.
- ❖ Damage to banana and papaya trees and near coastal agriculture due to salt spray. Damage to paddy and other standing crops.
- Inundation/localized flooding in low lying areas due to heavy rains
- ❖ Traffic may be disrupted due to poor visibility in association with heavy rain

(viil) Action suggested over Coastal Tamil Nadu, Puducherry and adjoining south coastal Andhra Pradesh

- ❖ Total suspension of fishing operations during 08th-10th December.
- ❖ Regulate onshore and off-shore operations during 08th-10th December.
- People are advised to be cautious while going outside.
- Regulate traffic.
- People should not move nearby to vulnerable structures.

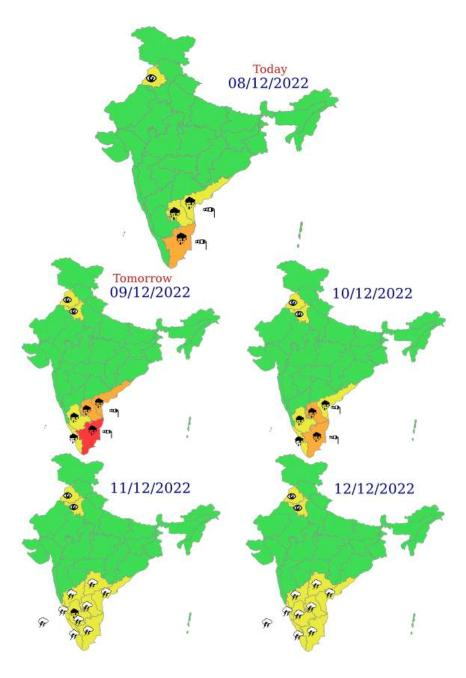
System is under continuous surveillance and the next bulletin will be issued at 1430 hours IST of today, the 08th Dec, 2022.

(Akhil Srivastava)
Scientist C, Cyclone Warning Division, New Delhi

Copy to: ACWC Kolkata/ ACWC Chennai/ CWC Bhubaneswar/CWCVisakhapatnam/MO Port Blair

IMD, DELHI

Multi hazard Warning Graphics

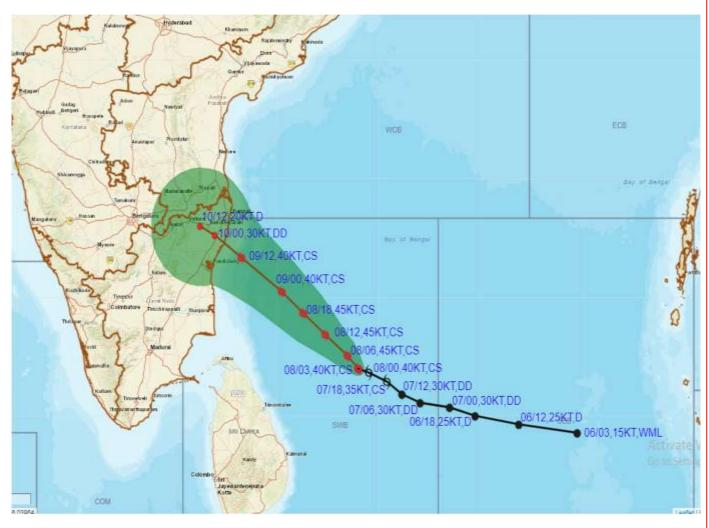


LEGEND: Spatial rainfall distribution: Isolated: <25%, A few: 26-50%, Many: 51-75%, Most: 76-100% Rainfall amount (mm): Heavy rain: 64.5 – 115.5, Very heavy rain: 115.6 – 204.4, Extremely heavy rain: 204.5 or more.





OBSERVED AND FORECAST TRACK OF CYCLONIC STORM 'MANDOUS' OVER SOUTHWEST BAY OF BENGAL BASED ON 0300 UTC OF 08th DECEMBER, 2022.



DATE/TIME IN UTC IST=UTC + 0530

L: LOW PRESSURE AREA

WML: WELL MARKED LOW PRESSURE AREA

D: DEPRESSION (17-27 KT)

DD: DEEP DEPRESSION (28-33 KT)

CS: CYCLONIC STORM (34-47 KT)
SCS: SEVERE CYCLONIC STORM (48-63KT)
VSCS: VERY SEVERE CYCLONIC STORM (64-89 KT)
ESCS: EXTREMELY SEVERE CYCLONIC STORM (90-119 KT)

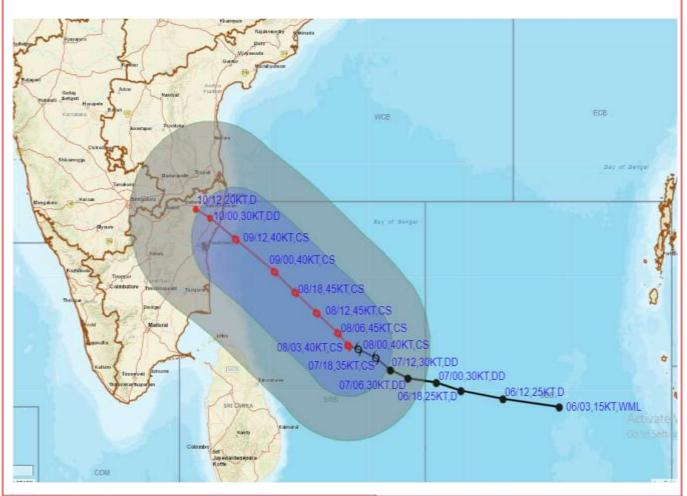
SuCS: SUPER CYCLONIC STORM € 120 KT)



CONE OF UNCERTAINTY



OBSERVED AND FORECAST TRACK ALONGWITH QUADRANT WIND DISTRIBUTION OF CYCLONIC STORM 'MANDOUS' OVER SOUTHWEST BAY OF BENGAL BASED ON 0300 UTC OF 08th DECEMBER, 2022.



DATE/TIME IN UTC IST=UTC + 0530

L: LOW PRESSURE AREA

WML: WELL MARKED LOW PRESSURE AREA

D: DEPRESSION (17-27 KT)

DD: DEEP DEPRESSION (28-33 KT) CS: CYCLONIC STORM (34-47 KT)

SCS: SEVERE CYCLONIC STORM (48-63KT)

VSCS: VERY SEVERE CYCLONIC STORM (64-89 KT)

ESCS: EXTREMELY SEVERE CYCLONIC STORM (90-119 KT)

SuCS: SUPER CYCLONIC STORM № 120 KT)

LESS THAN 34 KT

34.47 KT ≥ 48 KT

OBSERVED TRACK FORECAST TRACK

CONE OF UNCERTAINTY

AREA OF MAXIMUM SUSTAINED WIND SPEED:

28-33 KT (52-61 KMPH) 34-49 KT (62-91 KMPH)

■ 50.63 KT (92.117 KMPH) ■ ≥ 64 KT (≥118 KMPH)

IMPACT OVER THE SEA

MSW (knot/kmph)	Impact	Action
28-33 (52-61)	Very rough seas	Total suspension of fishing operations
34-49 (62-91)	High to very high seas	Total suspension of fishing operations
50-63 (92-117)	Very high seas	Total suspension of fishing operations
≥ 64 (≥118)	Phenomenal	Total suspension of fishing operations

Forecast distance (km) and direction of the centre from nearest 5 coastal stations									
Forecast Date and Time	Lead Period	Lat	Lon	Station 1	Station 2	Station 3	Station 4	Station 5	
08.12.22/0300	0	9.5	83.8	TRINCOMALEE (300,ENE)	BATTICALOA (305,NE)	MULLAITTIVU 1) (330.E)	POTTUVIL (365,NE)	VAVUNIYA (370,ENE)	
08.12.22/0600	3	9.8	83.5	TRINCOMALEE (280,ENE)	MULLAITTIVU 1) (300,ENE)	BATTICALOA (305,NE)	VAVUNIYA (350 ENE)	POTTUVIL (370,NNE)	
08.12.22/1200	9	10.3	82.9	MULLATTIVU 1) (255,ENE)	TRINCOMALEE (260,NE)	VAVUNIYA (315.ENE)	KANKASANTURAI 1) (315.E)	BATTICALOA (315,NNE)	
08.12.22/1800	15	10.8	82.3	MULLAITTIVU 1) (235.NE)	NAGAPPATTINAM (265.E)	KANKASANTURAI I) (265.ENE)	KARAIKAL (270.E)	TRINCOMALEE (270,NNE)	
09.12.22/0000	21	11.3	81.7	KARAIKAL (205,ENE)	NAGAPPATTINAM (210,ENE)	PARANGIPETTAI (210,E)	CUDDALORE (215,ESE)	MO PONDICHERRY (215,ESE)	
09.12.22/1200	33	12.1	80.6	MO PONDICHERRY (85,E)	CUDDALORE (93,ENE)	CHENNALMINAMBAKKAM (110,SSE)	PARANGIPETTAI (110,NE)	NUMGAMBAKKAM (115,SSE)	
10.12.22/0000	45	12.6	79.9	CHENNALMINAMBAKKAM (50,SW)	NUMGAMBAKKAM (60,SSW)	MO PONDICHERRY (70,N)	TIRUTTANI (70,SSE)	VELLORE (85,ESE)	
10.12.22/1200	57	12.8	79.5	TIRUTTANI (35.S)	VELLORE (40,ESE)	CHENNAL/MINAMBAKKAM (75,WSW)	NUMGAMBAKKAM (80,WSW)	TIRUPATHI (95.S)	

Fishermen warning graphics Day 1: 08.12.2022/11:30AM to 09.12.2022/05:30AM Day 2: 09.12.2022/05:30AM to 10.12.2022/05:30AM NWA ECA SEA Day 4: 11.12.2022/05:30AM to 12:12)2022/05:30AM Day 3: 10.12.2022/05:30AM to 11.12.2022/05:30AM "WCA" "WCA" ECB NO WARNING SWA SEB SWA SEB Day 5: 12.12.2022/05:30AM to 13.12.2022/05:30AM Squally WX with wind speed 40-45 kmph gusting to 55 kmph Squally WX with wind speed 45-55 kmph gusting to 65 kmph Squally wind speed 45-55 kmph gusting to 65 kmph Squally wind with wind speed 55-65 kmph gusting to 75 kmph Gale wind with wind speed 70-80 kmph gusting to 90 kmph Gale wind with wind speed 89-90 kmph gusting to 100 kmph YEMEN WCA "

NAS

SEB

NO WARNING

SEA

SWA

Fishermen are advised not to

venture into the marked areas.



Maximum peak storm surge of 0.4m over and above the astronomical tide is forecasted near Thiruvidanthai- Chengalpattu, Tamil Nadu.